SULVOZ MILA

Miami River Greenway Project and Roadway Improvements at Gerry Curtis Park City of Miami District 1





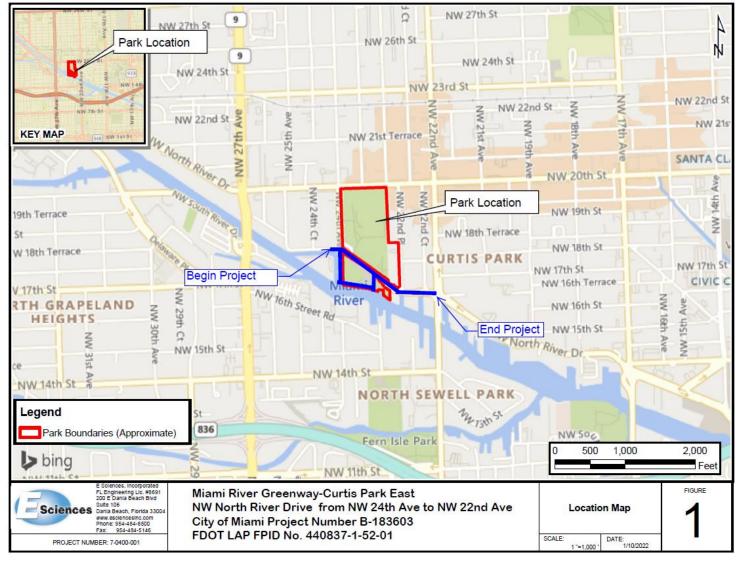
Alejandro A. Leon, PE
Office of Capital Improvements (OCI)
May (week of 5/xx) 2022





Project and Park Locations















- Extends the Miami River Greenway
- The Miami River Greenway is an urban greenway project that will eventually form an uninterrupted walkway from the mouth of the river in Downtown Miami to the Dolphin Expressway near the Civic Center area.
- Follows the Miami River Greenway Action Plan
- Correct current deficiencies in the alignment of NW North River Drive
- Provide a Rectangular Flashing beacon to enhance connectivity between sections of the park North and South of the Roadway
- Provide Decorative street lighting, landscaping, and greenway elements.







Project Consists of Two Sections:



Section A (BLUE) - Roadway Improvements from NW 24th Avenue to NW 22nd Avenue on NW N. River, including NW 24th Avenue **Section B (RED)**- Improvements to existing riverwalk inside the Gerry Curtis Park





Project Consists of Two Sections:



Section A improvements:

- Realignment of NW North River Drive
- Drainage Improvements and new curbs and gutters
- Road reconstruction and milling and resurfacing, paving and markings
- Rectangular Flashing Beacon
- Additional traffic signs
- Pedestrian crosswalks
- Sidewalk replacement, according to Miami River Greenway guidelines
- ADA compliant ramps
- Decorative street lighting
- Improved functionality of boat ramp

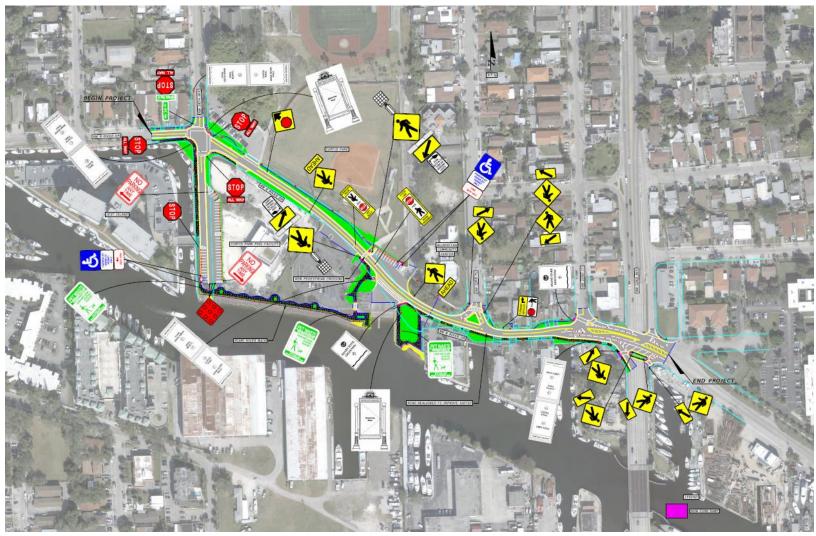
Section B improvements:

- Solar pedestrian lighting
- Enhanced pedestrian trail for full park connectivity
- Additional paths within park area on East side of boat ramps
- Pet waste plastic bag dispensers
- Benches and trash receptacles
- Landscaping improvements
- ADA compliant ramps



Section A improvements:







Section A improvements:



Rapid Rectangular Flashing Beacon (RRFB) being installed for pedestrian connectivity



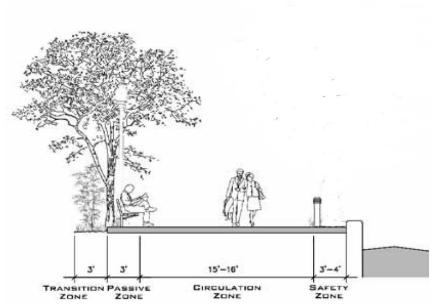


Boat Ramp Functionality is also improved by shifting the roadway towards the North



Section B improvements:













Section 4(f) of the Department of Transportation Act



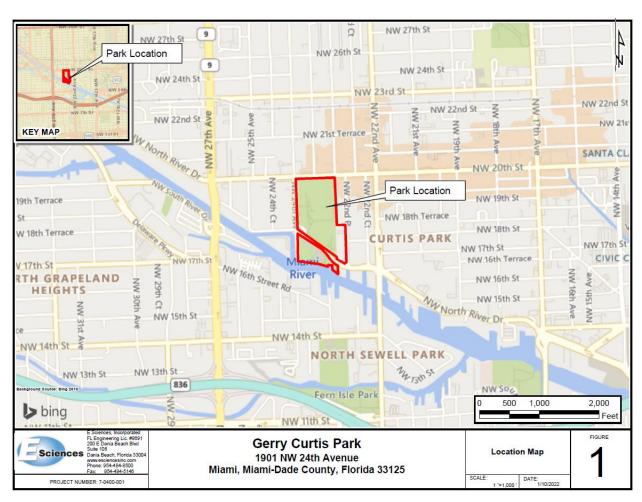
- □ Policy that prescribes the process when a federally funded transportation project requires the use of a significant Section 4(f) property.
- □ Section 4(f) properties are:
 - Public Parks and Recreation Areas
 - Public Wildlife and Waterfowl Refuges
 - Public or Private Historic Sites
- □ Use can mean:
 - permanent incorporation
 - temporary occupancy
 - proximity impacts to activities, features and attributes of the resource.



Section 4(F) resources: Curtis Park



Gerry Curtis Park is a significant Section 4(f) Property.



Elements in Curtis Park:

- Sports Fields
- Sports Courts
- Track
- Boat Ramp
- Swimming Pool
- Community Center
- Playground

None of these elements will be impacted by our project.



Solution: Section 4(f) de minimis Determination



- A de minimis impact is one that would not adversely affect the activities, features or attributes that qualify the park for protection under Section 4(f).
- □ Work to be done within the Park
 - Roadway reconstruction as part of the re-alignment
 - Construction of the Miami River Greenway path
 - Widening of the sea-wall header and installation of the 3' safety zone as per greenway requirements
 - Sidewalks
 - Drainage
 - Installation of additional landscaping
 - Lighting, benches
 - Trashcans
 - Way-finding signage.
- FDOT and the City of Miami are going to pursue this determination.



Solution: Section 4(f) de minimis Determination



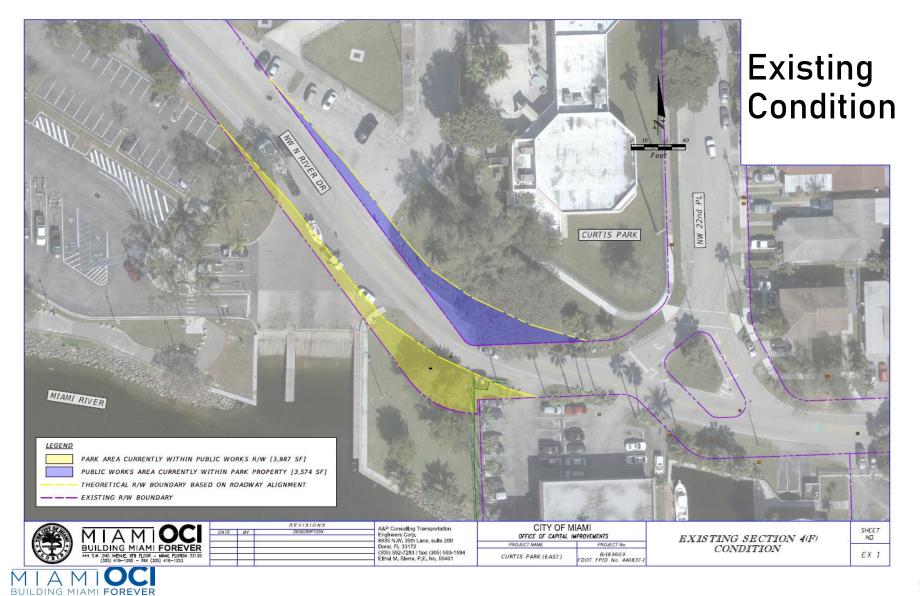
- Project impacts are minimal and will not adversely affect the activities, features and attributes of Gerry Curtis Park.
- The Official with Jurisdiction (Parks and Recreation Department) must concur with this finding.
- Documentation, including Public Involvement, to be included in project file and approved by FDOT.
- Land transfer between Resilience and Public Works (RPW) and Parks
 - and Recreation Departments
- 7,333 square feet (0.17 acres)
 transfer from RPW to Parks
- □ 3,574 square feet (0.08 acres) transfer from Parks to RPW
- To be vetted at a CityCommission Meeting



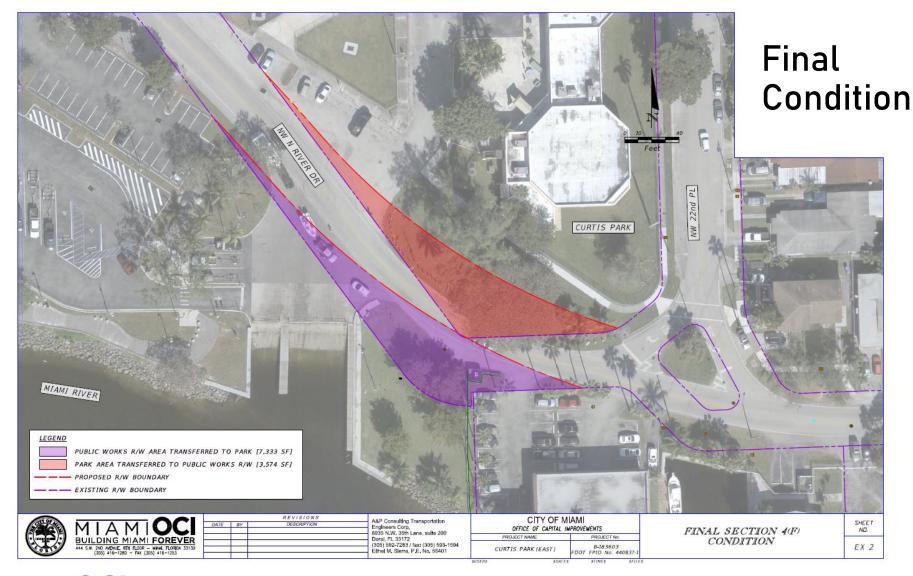


Section 4(F) resources: Need land swap between Resilience & Public Works (RPW) and Parks





Section 4(F) resources: Need land swap between Resilience & Public Works (RPW) and Parks





Schedule



- Design and Permitting Complete: early December 2022
- □ Begin Procurement Phase: late December 2022
- Begin Construction: September 2023 (estimated)
- Construction Duration: Approximately one year



Stay in touch: Contact the OCI Outreach Team at (305)416-1280, or via e-mail at askOCI@miamigov.com. Visit our website at: www.miamigov.com/OCI



Any Questions?

Thank you!



